5.7.1.3

Anglesey Area of Outstanding Natural Beauty and its Setting Chapter 7 – Figure 3


A888889


National Grid (North Wales Connection Project)

Regulation 5(2)(a) including (l) and (m) of the Infrastructure Planning (Applications: Prescribed Forms and Procedure) Regulations 2009

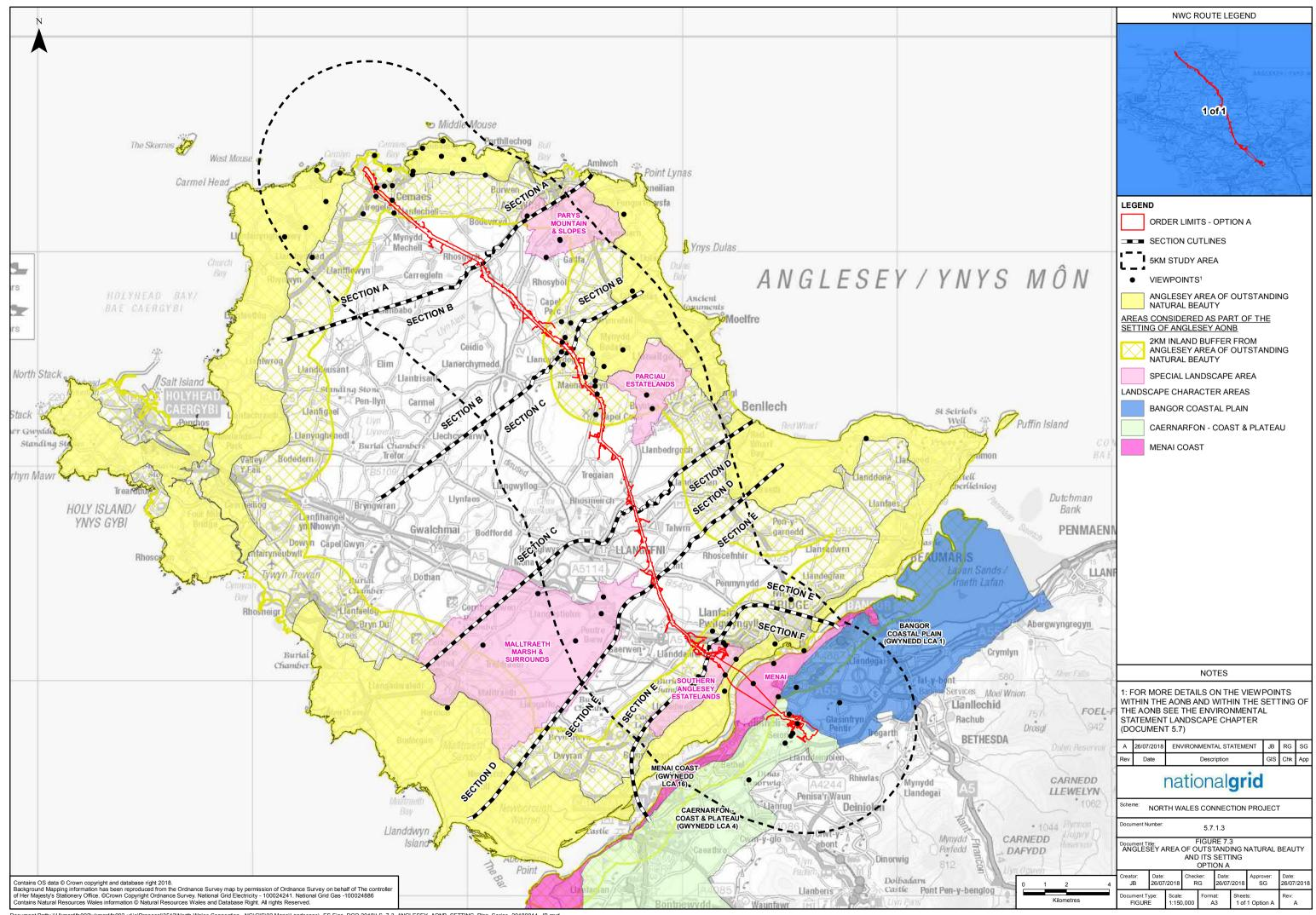
Application Reference EN020015

nationalgrid

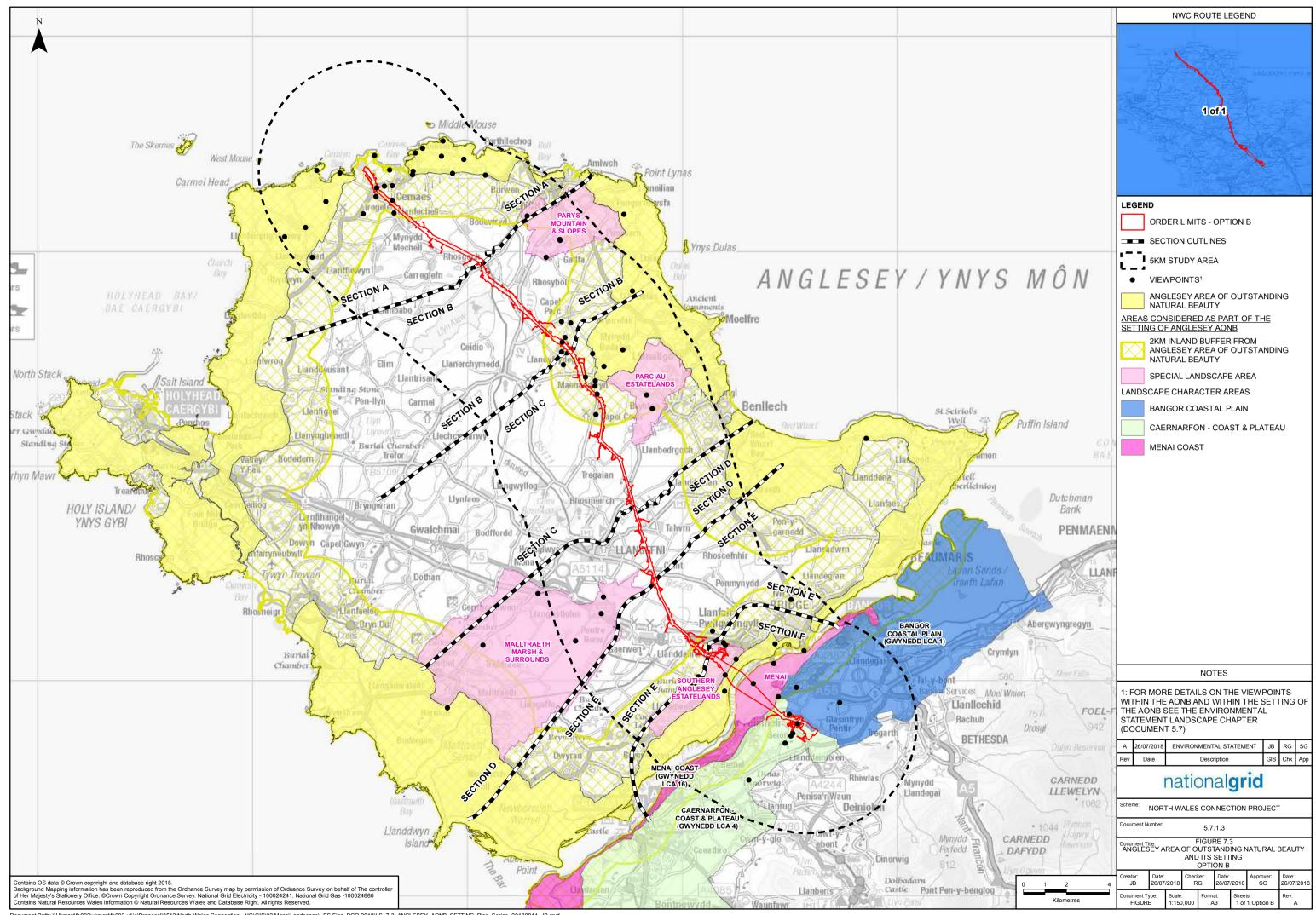




September 2018



nent Path: \\Ukmcr1fp002\ukmcr1fp002-v1ie\Proposal3512\North Wales Connection - NG\GIS\02 Maps\Landscape_ES Figs_DCO 2018\LS_7-3_ANGLESEY_AONB_SETTING_Plan_Series_20180814_JB.mxd



nent Path: \\Ukmcr1fp002\ukmcr1fp002-v1ie\Proposal3512\North Wales Connection - NG\GIS\02 Maps\Landscape_ES Figs_DCO 2018\LS_7-3_ANGLESEY_AONB_SETTING_Plan_Series_20180814_JB.mxd